



- **☐** Introductory Remarks
- ☐ LAC Agenda
- Next Steps







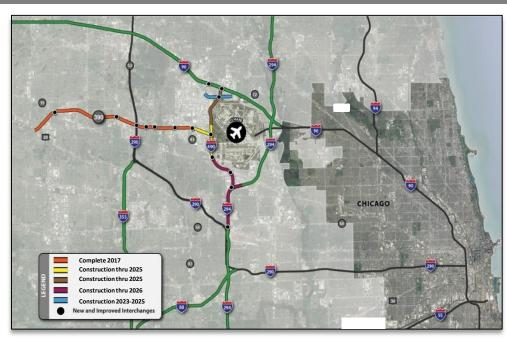
# Elgin O'Hare Western Access Improvements and Benefits

#### **☐** Project improvements

- ✓ 17 new miles of toll roads (Illinois Route 390 and I-490)
- √ 15 new and improved interchanges
- √ 31 miles of associated arterial/local road improvements

#### **☐** Project benefits

- √ Congestion relief
- ✓ Access (including Western Access to O'Hare)
- ✓ Up to 65,000 direct and indirect jobs by 2040

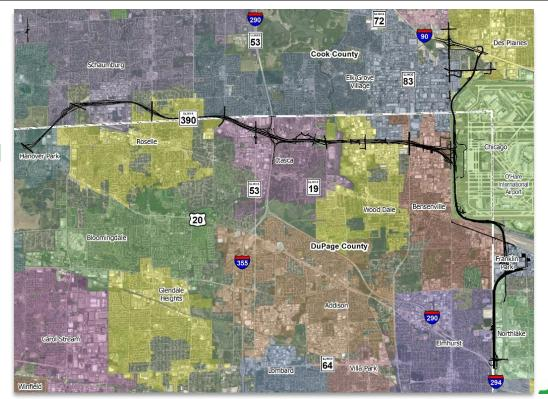




Elgin O'Hare Western Access *Implementation* Elmhurst Road/I-90 Interchange Complete 2017 I-490: I-294 to I-90 O'Hare IL 390: US 20 to Design/ **Meacham Road** Construction Complete 2016 IL 390: thru 2026 Meacham to IL 83 Irving Park Rd **Complete** 2017 \$3.4 billion project Construction from 2013 to 2026 Major components completed and operational in 2017 ✓ IL 390 open from US 20 to IL 83 ✓ I-90/Elmhurst Road Diverging Diamond Interchange North Ave. I-490 implementation by 2026

# Elgin O'Hare Western Access Partnership essential to success

- □ Collaboration with local agencies is instrumental to EOWA
  - ✓ Leadership
  - ✓ Advocacy



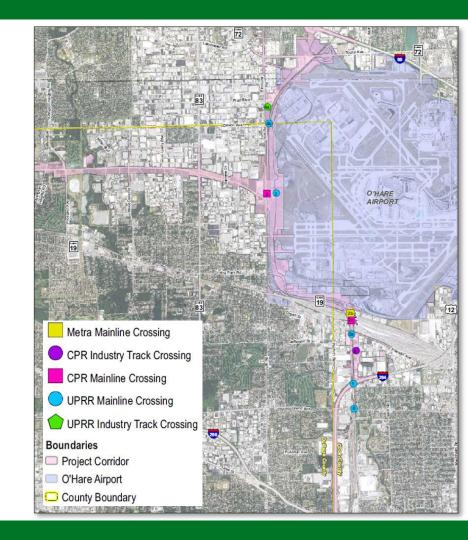






#### **Railroad Coordination**

- ☐ Railroad Agreements Executed
  - ✓ UP May 2020
  - ✓ CP March 2021
- Required approvals
  - ✓ Illinois Commerce Commission approval
  - ✓ Railroad design approvals
  - ✓ Right of entry/flagging
  - ✓ Utility crossing agreements
  - ✓ Construction & Maintenance agreements



#### City of Chicago Coordination

- Agreement approved March 2022!!!
  - ☐ Revised I-490 south leg alignment
  - ☐ Compatibility with Western Landside development area
  - ☐ Implementation timeline (EOWA and City Projects)

#### **Special thanks to:**

- DuPage County
- Cook County
- Village of Franklin Park
- Village of Bensenville
- Illinois Department of Transportation









#### I-490 includes 3 Major System Interchanges



C) I-90 at I-490 – Looking East

### I-490/I-294 System Interchange

- Provides I-490 movement to/from north
- □ Ramp S2 will carry NB I-294 over UPRR, NB and SB I-294
  - ✓ 2,000 ft long
  - √ 10 spans
- ☐ Interchange construction began Fall2021 extending through 2023





### I-490/I-294 Interchange - Looking North

#### **Existing**



#### **Proposed**





### Elgin O'Hare Western Access Ongoing Work I-490 and I-294 Interchange







Northbound Ramp from I-294 to I-490

## Elgin O'Hare Western Access Ongoing Work 1-490 and 1-294 Interchange





Northbound Ramp from I-294 to I-490





### IL 390 Construction to O'Hare

Looking east



## I-490/IL 390 Interchange Enhanced Western Access

- ☐ Full directional access to IL 390 and I-490 and ingress/egress to O'Hare
  ✓ Local access
- ☐ 6 flyover ramp bridges over York Road, UPRR, CPRR and I-490
- □ Ramp bridge construction to begin 2023; construction thru 2025








### I-490/IL 390 Interchange Ongoing Work





Interchange Ramp Construction West of York Road







### I-490/I-90 System Interchange

- ☐ Full access between I-490 and I-90
- Advance construction complete; interchange construction underway through 2025







### I-490/I-90 Interchange - Looking East Bridges over Touhy Avenue Reservoir



- ☐ Multi-span NB and SB bridges over MWRDGC's Touhy Avenue Reservoir
  - ✓ Provides flood storage capacity (1200 ac-ft) for Higgins Creek watershed and O'Hare Airport
  - Storage capacity maintained during/post construction



## Elgin O'Hare Western Access Ongoing Work 1-490 and 1-90 Interchange



Touhy Ave Reservoir

I-490 over MWRD Touhy Avenue Reservoir

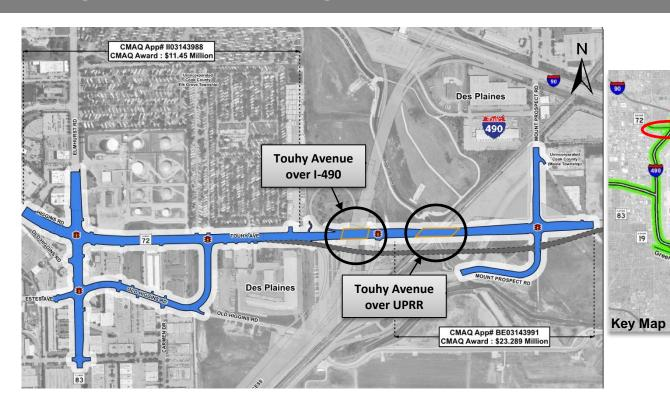
**Proposed** 





## Touhy Avenue Improvements CMAQ grant funding; CCDOTH design and construction

- ☐ Bridges over I-490 and UPRR
  - ✓ Removal of atgrade RR intersection
- Realignment of MtProspect Road
- Quadrant bypass at Elmhurst Road



O'Hare

## Touhy Avenue Improvements CCDOTH Design & Construction

- Design completed by CCDOTH
- ☐ Schedule:
  - ✓ Construction start spring 2023 thru 2025
- ☐ Funding:
  - ✓ CMAQ funding \$34.7M
  - ✓ CCDOTH investment \$27.3M
  - Remaining reimbursed by Tollway



**Bridges - Looking south** 



Realignment of Mt Prospect Road - Looking west

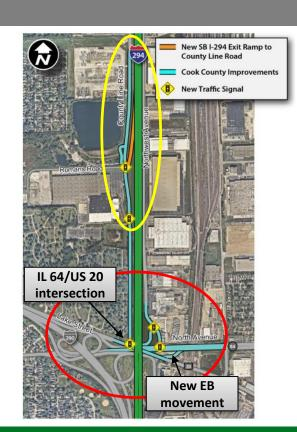


**Quadrant Bypass - Looking northwest** 



## I-294 at North Avenue CCDOTH Construction

- Tollway completed design effort in partnership with Elmhurst and Northlake
- North Avenue Interchange:
  - ✓ Direct access to EB IL 64
  - ✓ Construction mid-2021 thru 2024
- ☐ County Line Road reconstruction:
  - ✓ New SB exit from I-294
  - ✓ Construction mid-2022 thru 2023
- ☐ Funding:
  - ✓ CMAQ funding \$31.7M
  - ✓ Tollway to reimburse CCDOTH for local match



# I-294 at North Avenue CCDOTH Construction









# Franklin Avenue/Green Street Improvements CCDOTH Design & Construction

- **□** Scope of work:
  - ✓ Reconstruction and widening
  - ✓ Intersection improvements at County Line Road
  - √ Bicycle/ pedestrian accommodations
- ☐ Schedule:
  - ✓ Construction mid-2023 thru 2024
- Funding:
  - ✓ CMAQ funding \$19.9M
  - ✓ Tollway to reimburse CCDOTH for local match



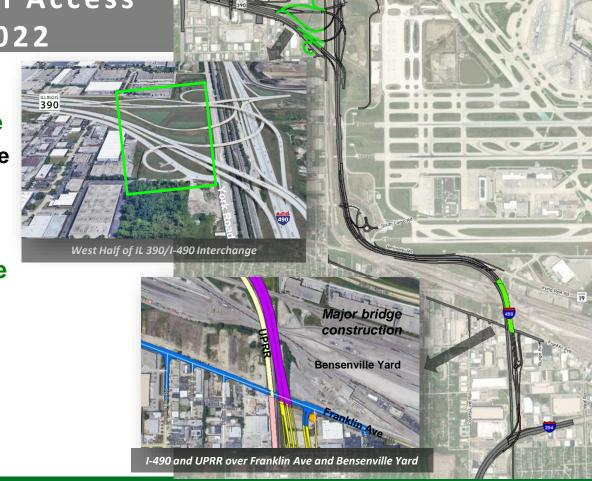
## Franklin Avenue Improvements VOFP Design & Construction

- Scope of work
  - ✓ Reconstruction and widening
  - ✓ Intersection improvements at Wolf Road,
     William Drive, Mannheim Road.
  - √ Bicycle/ pedestrian accommodations
- ☐ Cost
  - ✓ Overall Cost = \$34M
  - ✓ Tollway Contribution
- Schedule
  - ✓ Construction mid-2022 thru 2024



## Elgin O'Hare Western Access Upcoming Work in 2022

- ☐ Western Access Interchange
  - ✓ IL 390 and I-490 Interchange construction west of York Road
- ☐ I-490 NB/SB bridges over Franklin Ave and Bensenville Yard
- ☐ Union Pacific Railroad track realignment







#### **Next Steps**

- LAC membership
- Frequency of Future Meetings
- Next LAC Meeting
  - Location
  - Date/Time