#### **Background**

Section 713, Subsection 2 of the Amended and Restated Trust Indenture of The Illinois State Toll Highway Authority (the "Tollway") effective March 31, 1999 ("Indenture"), requires the Tollway at all times to fix, charge and collect such tolls for the use of the Tollway System as shall be required in order that in each Fiscal Year Net Revenues shall at least equal the Net Revenue Requirement for such Fiscal Year. All capitalized terms not defined herein are as defined in the Indenture.

Section 713, Subsection 3, of the Indenture requires that on or before October 31 of each Fiscal Year the Tollway shall cause the Traffic Engineers to make a written estimate of the revenues from tolls for the last four months of such Fiscal Year and for the next Fiscal Year and shall complete a review of its financial condition for the purpose of estimating whether the Net Revenues for such Fiscal Year were, and for the next succeeding Fiscal Year will be, sufficient to comply with Section 713, Subsection 2 of the Indenture, and that the Tollway shall, by resolution, make a determination with respect thereto. Such review shall take into consideration the anticipated completion date of any uncompleted Projects and the issuance of future Series of Bonds if necessary to finance the completion of such Projects.


The Tollway has caused the described estimates to be prepared and the review to be performed as required by the Indenture.

#### **Resolution**

The Illinois State Toll Highway Authority hereby determines, in accordance with the Indenture, that the Tollway's Net Revenues for the current 2016 Fiscal Year and the upcoming 2017 Fiscal Year have been and will be sufficient to comply with the Net Revenue Requirement and other provisions of the Indenture.

# **Resolution - Continued**

The Chief of Finance is designated as an Authorized Officer for the purposes of preparing and filing such certificates and estimates as are required to be prepared and filed in accordance with Section 713, Subsection 3 of the Indenture.



#### **Background**

The Illinois State Toll Highway Authority (the "Tollway") had previously issued a Tollway Request for Proposal No. 13-0118 to procure Cyber Liability Insurance Program Services. On March 27, 2014, the Board approved resolution number 20284 which provided for the engagement of Mesirow Insurance Services ("Mesirow") to provide Insurance Broker Services for the purpose of obtaining competitive proposals for a cyber liability insurance program. The services approved were for the period of May 1, 2014 through July 31, 2019 for an upper limit of compensation not to exceed \$39,000.00.

The Insurance Broker, Mesirow, obtained quotes from insurance carriers for cyber liability coverages. Based on the recommendation of Mesirow the proposal from Beazley Insurance Company is recommended for a one-year period commencing January 1, 2017 through December 31, 2017.

The Cyber Liability Insurance policy coverage will include Security and Privacy Liability, Breach Response Services, Cyber Extortion, Network Business Interruption and other related coverage. The base aggregate limit is \$10,000,000.00 subject to the retention of \$500,000.00. The notification expense coverage will be up to two million individuals subject to the retention of 250 individuals.

#### **Resolution**

The proposal from Beazley Insurance Company is accepted for a one-year period commencing January 1, 2017 through December 31, 2017 for the annual premium amount of \$117,957 plus 3.7% surplus lines taxes/fees, in an estimated total amount of \$122,321.41.

# **Resolution - Continued**

The Chairman or the Executive Director is hereby authorized to sign any and all documentation necessary to effectuate said procurement of coverage for and on behalf of the Tollway, subject to the approval of the General Counsel, and the Chief of Finance is authorized to issue warrants in payment thereof.


Approved by: Chairman

# **Background**

The Illinois State Toll Highway Authority (the "Tollway") is interested in procuring Bulk Rock Salt through the Central Management Services ("CMS") master contract with Compass Minerals America, Inc. (Tollway Contract No. 16-0099) for an upper limit of compensation not to exceed \$517,548.00. These goods and/or services are being obtained pursuant to JCAR Section 1.1040 of the Central Procurement Authority of the Chief Procurement Officer for General Services.

# **Resolution**

The utilization of the CMS master contract for the purchase of Bulk Rock Salt from Compass Minerals America, Inc. (Tollway Contract No. 16-0099) is approved in an amount not to exceed \$517,548.00. As may be necessary, the Chairman or the Executive Director is authorized to execute the appropriate documents in connection therewith, subject to the approval of the General Counsel, the Chief of Procurement is authorized to issue the necessary purchase orders and contract purchase orders and any other necessary documents in connection therewith, and the Chief of Finance is authorized to issue warrants in payment thereof.




## **Background**

The Illinois State Toll Highway Authority (the "Tollway") is interested in procuring SKT Guardrail Parts. Pursuant to the Tollway's Invitation for Bid No. 16-0048, the Tollway has determined that Cicero Mfg. & Supply Company, Inc. is the lowest responsive and responsible bidder for SKT Guardrail Parts for an upper limit of compensation not to exceed \$132,226.50.

## **Resolution**

The bid from Cicero Mfg. & Supply Company, Inc. for the purchase of SKT Guardrail Parts is accepted. Contract No. 16-0048 is approved in an amount not to exceed \$132,226.50. As may be necessary, the Chairman or the Executive Director is authorized to execute the appropriate documents in connection therewith, subject to the approval of the General Counsel, the Chief of Procurement is authorized to issue the necessary purchase orders and contract purchase orders and any other necessary documents in connection therewith, and the Chief of Finance is authorized to issue warrants in payment thereof.




#### **Background**

The Illinois State Toll Highway Authority (the "Tollway") is interested in procuring Electronic Parts for Tollway communication equipment. Pursuant to the Tollway's Invitation for Bid No. 14-0068, the Tollway has determined that J.P. Simons & Co. is the lowest responsive and responsible bidder for Electronic Parts for an upper limit of compensation not to exceed \$88,505.00.

# **Resolution**

The bid from J.P. Simons & Co. for the purchase of Electronic Parts is accepted. Contract No. 14-0068 is approved in an amount not to exceed \$88,505.00. As may be necessary, the Chairman or the Executive Director is authorized to execute the appropriate documents in connection therewith, subject to the approval of the General Counsel, the Chief of Procurement is authorized to issue the necessary purchase orders and contract purchase orders and any other necessary documents in connection therewith, and the Chief of Finance is authorized to issue warrants in payment thereof.




#### **Background**

The Illinois State Toll Highway Authority (the "Tollway") has previously purchased Bituminous Hot-Mix Asphalt (Contract No. 14-0121) from Arrow Road Construction Company; Peter Baker & Son Co.; K-Five Hodgkins, LLC; Curran Contracting Company; and Gallagher Materials Corp. It is in the best interest of the Tollway, pursuant to the terms and conditions of the contract, to exercise the renewal option and increase the upper limit of compensation of said contract by an aggregate amount not to exceed \$117,825.00 for the purchase of additional Bituminous Hot-Mix Asphalt.

## **Resolution**

The renewal option and associated increase to the upper limit of compensation of Contract 14-0121 for the purchase of additional Bituminous Hot-Mix Asphalt from Arrow Road Construction Company; Peter Baker & Son Co.; K-Five Hodgkins, LLC; Curran Contracting Company; and Gallagher Materials Corp. is approved. An award in favor of each of the foregoing entities under Contract 14-0121 is approved in an aggregate amount not to exceed \$117,825.00 (increase from \$113,400.00 to \$231,225.00). As may be necessary, the Chairman or the Executive Director is authorized to execute the appropriate documents in connection therewith, subject to the approval of the General Counsel, the Chief of Procurement is authorized to issue the necessary purchase orders and contract purchase orders and any other necessary documents in connection therewith, and the Chief of Finance is authorized to issue warrants in payment thereof




# **Background**

The Illinois State Toll Highway Authority (the "Tollway") has previously purchased Employee Assistance Program Services (Contract No. 12-0102R) from Perspectives, Ltd. It is in the best interest of the Tollway, pursuant to the terms and conditions of the contract, to exercise the renewal option and increase the upper limit of compensation of said contract by an amount not to exceed \$80,000.00 for the purchase of additional Employee Assistance Program Services.

# **Resolution**

The renewal option and associated increase to the upper limit of compensation of Contract No. 12-0102R for the purchase of additional Employee Assistance Program Services from Perspectives, Ltd. is approved in an amount not to exceed \$80,000.00 (increase from \$120,000.00 to \$200,000.00). As may be necessary, the Chairman or the Executive Director is authorized to execute the appropriate documents in connection therewith, subject to the approval of the General Counsel, the Chief of Procurement is authorized to issue the necessary purchase orders and contract purchase orders and any other necessary documents in connection therewith, and the Chief of Finance is authorized to issue warrants in payment thereof.




# **Background**

The Illinois State Toll Highway Authority (the "Tollway") has previously purchased Pre-Employment Screening and Testing Services (Contract No. 13-0016R) from Midwest Rehabilitation Services, Ltd. It is in the best interest of the Tollway, pursuant to the terms and conditions of the contract, to exercise the renewal option and increase the upper limit of compensation of said contract by an amount not to exceed \$54,350.00 for the purchase of additional Pre-Employment Screening and Testing Services.

# **Resolution**

The renewal option and associated increase to the upper limit of compensation of Contract No. 13-0016R for the purchase of additional Pre-Employment Screening and Testing Services from Midwest Rehabilitation Services, Ltd. is approved in an amount not to exceed \$54,350.00 (increase from \$163,050.00 to \$217,400.00). As may be necessary, the Chairman or the Executive Director is authorized to execute the appropriate documents in connection therewith, subject to the approval of the General Counsel, the Chief of Procurement is authorized to issue the necessary purchase orders and contract purchase orders and any other necessary documents in connection therewith, and the Chief of Finance is authorized to issue warrants in payment thereof.



#### **Background**

The Illinois State Toll Highway Authority (the "Tollway") is interested in procuring Kronos Hardware, Software, Maintenance, and Support as a Sole Source Contract (No. 16-0106) from Kronos Incorporated for an upper limit of compensation not to exceed \$142,132.45. The Tollway plans to competitively solicit a timekeeping system and services in the next year. The Tollway is authorized to procure these goods and services pursuant to Section 30 ILCS 500/20-25 of the Illinois Procurement Code, which requires statutory advance public notice of at least two weeks. No interested parties requested a hearing to contest a contract award to Kronos Incorporated and, with no objections having been noted, it was approved by the State's Chief Procurement Officer for General Services.

# **Resolution**

The sole source quote from Kronos Incorporated for the purchase of Kronos Hardware, Software, Maintenance, and Support is accepted. Contract No. 16-0106 is approved in an amount not to exceed \$142,132.45. As may be necessary, the Chairman or the Executive Director is authorized to execute the appropriate documents in connection therewith, subject to the approval of the General Counsel, the Chief of Procurement is authorized to issue the necessary purchase orders and contract purchase orders and any other necessary documents in connection therewith, and the Chief of Finance is authorized to issue warrants in payment thereof.

Approved by: Chairman

#### **Background**

The Illinois State Toll Highway Authority (the "Tollway") advertised for sealed bids on Contract RR-16-5715 for Bridge and Ramp Repairs, on the Jane Addams Memorial Tollway (I-90) from Milepost 2.7 (Rockton Road) to Milepost 13.5 (Spring Creek Road). The lowest responsible bidder on Contract No. RR-16-5715 is William Charles Construction Company, LLC in the amount of \$3,379,021.62.

# **Resolution**

Contract No. RR-16-5715 is awarded to William Charles Construction Company, LLC in the amount of \$3,379,021.62, subject to all required approvals, the contractor satisfying applicable DBE, financial, and all other contract award requirements, and execution of all contract documents by the bidder and the Tollway.

The Chairman or the Executive Director is authorized to execute the aforementioned Contract, subject to the approval of the General Counsel and the Chief of Finance is authorized to issue warrants in payment thereof.

If the bidder fails to satisfy the contract award requirements, the Executive Director is authorized to approve an award to the next lowest responsible bidder, in accordance with the applicable contract award requirements.

Approved by: Chairman

## **Background**

The Illinois State Toll Highway Authority (the "Tollway") advertised for sealed bids on Contract RR-16-5714 for Deck Patching, Mile Long Bridge, on the Tri-State Tollway (I-294) from Milepost 20.6 to Milepost 22.4. The lowest responsible bidder on Contract No. RR-16-5714 is Acura, Inc. in the amount of \$4,558,668.35.

# **Resolution**

Contract No. RR-16-5714 is awarded to Acura, Inc. in the amount of \$4,558,668.35, subject to all required approvals, the contractor satisfying applicable DBE, financial, and all other contract award requirements, and execution of all contract documents by the bidder and the Tollway.

The Chairman or the Executive Director is authorized to execute the aforementioned Contract, subject to the approval of the General Counsel and the Chief of Finance is authorized to issue warrants in payment thereof.

If the bidder fails to satisfy the contract award requirements, the Executive Director is authorized to approve an award to the next lowest responsible bidder, in accordance with the applicable contract award requirements.

Approved by:	K.
	Chairman

#### **Background**

The Illinois State Toll Highway Authority (the "Tollway") advertised for sealed bids on Contract RR-16-9192 for Queue Detection and Warning System, on the Southbound Tri-State Tollway (I-294) at I-294/95th St. Interchange, Milepost 19.4 to Milepost 17.4. The lowest responsible bidder on Contract No. RR-16-9192 is Hecker and Company, Inc. in the amount of \$827,669.97.

#### **Resolution**

Contract No. RR-16-9192 is awarded to Hecker and Company, Inc. in the amount of \$827,669.97, subject to all required approvals, the contractor satisfying applicable DBE, financial, and all other contract award requirements, and execution of all contract documents by the bidder and the Tollway.

The Chairman or the Executive Director is authorized to execute the aforementioned Contract, subject to the approval of the General Counsel and the Chief of Finance is authorized to issue warrants in payment thereof.

If the bidder fails to satisfy the contract award requirements, the Executive Director is authorized to approve an award to the next lowest responsible bidder, in accordance with the applicable contract award requirements.


Approved by: .	AR .	
	Chairman	

## **Background**

It is necessary and in the best interest of The Illinois State Toll Highway Authority (the "Tollway") to obtain Design Services, on the North-South bypass of the Elgin O'Hare Western Access (EOWA) including ramps at County Line Road and Mt. Prospect Road and the Franklin Avenue/Green Street Interchange, on Contract No. I-15-4657. AMEC Foster Wheeler Environment & Infrastructure, Inc./T.Y. Lin International Great Lakes, Inc. (TM) has submitted a proposal to provide the services for an upper limit of compensation not to exceed \$13,491,452.94. The proposal is for professional services and the services were procured pursuant to 30 ILCS 500/30-15 of the Illinois Procurement Code.

## **Resolution**

The Chief Engineer is authorized to negotiate an agreement with AMEC Foster Wheeler Environment & Infrastructure, Inc./T.Y. Lin International Great Lakes, Inc. (TM) to obtain Design Services, for Contract No. I-15-4657, with an upper limit of compensation not to exceed \$13,491,452.94, subject to review and approval of the General Counsel. The Chairman or the Executive Director is authorized to execute the Agreement and the Chief of Finance is authorized to issue warrants in payment thereof.



# RESOLUTION NO. NOT APPROVED

# **Background**

It is necessary and in the best interest of The Illinois State Toll Highway Authority (the "Tollway") to obtain Consulting Engineer Services and Trust Indenture Services, Systemwide, on Contract No. RR-15-9975R. AECOM Technical Services, Inc. has submitted a proposal to provide the services for an upper limit of compensation not to exceed \$43,426,080.00. The proposal is for professional services and the services were procured pursuant to 30 ILCS 500/30-15 of the Illinois Procurement Code.

AECOM Technical Services, Inc. has submitted a proposal to provide Trust Indenture and consulting Engineering services for an initial three-year period, from January 1, 2017 to December 31, 2019, for an upper limit of compensation not to exceed \$43,426,080.00.

# **Resolution**

The Chief Engineer is authorized to negotiate an agreement with AECOM Technical Services, Inc. to obtain Consulting Engineer Services and Trust Indenture Services, for Contract No. RR-15-9975R, with an upper limit of compensation not to exceed \$43,426,080.00, subject to review and approval of the General Counsel. The Chairman or the Executive Director is authorized to execute the Agreement and the Chief of Finance is authorized to issue warrants in payment thereof.

Approved by: \_

Chairman


#### **Background**

It is necessary and in the best interest of The Illinois State Toll Highway Authority (the "Tollway") to obtain Traffic Engineer Services, Systemwide, on Contract No. RR-15-9976R. CDM Smith Inc. has submitted a proposal to provide the services for an upper limit of compensation not to exceed \$13,600,000.00. The proposal is for professional services, and the services were procured pursuant to 30 ILCS 500/30-15 of the Illinois Procurement Code.

CDM Smith Inc. has submitted a proposal to provide Trust Indenture and consulting Engineering services for an initial three-year period, from January 1, 2017 to December 31, 2019, for an upper limit of compensation not to exceed \$13,600,000.00.

# **Resolution**

The Chief Engineer is authorized to negotiate an agreement with CDM Smith Inc. to obtain Traffic Engineer Services, for Contract No. RR-15-9976R, with an upper limit of compensation not to exceed \$13,600,000.00, subject to review and approval of the General Counsel. The Chairman or the Executive Director is authorized to execute the Agreement and the Chief of Finance is authorized to issue warrants in payment thereof.



#### **Background**

The Illinois State Toll Highway Authority (the "Tollway"), pursuant to Resolution No. 19681 approved April 26, 2012 entered into an Agreement with HDR Engineering, Inc. on Contract I-11-4017 for Design Services for Reconstruction and Add Lane, on the Jane Addams Memorial Tollway (I-90) Milepost 68.2 (IL Route 53) and Milepost 61.3 (Higgins Road).

Per Tollway request, HDR Engineering, Inc. has submitted a proposal to provide Supplemental Design Services for Contract I-11-4017, increasing the contract upper limit by \$377,492.00, from \$24,857,824.00 to \$25,235,316.00. It is necessary and in the best interest of the Tollway to accept the proposal from HDR Engineering, Inc.

#### **Resolution**

The Chief Engineer is authorized to negotiate a Supplemental Agreement with HDR Engineering, Inc. consistent with the aforementioned proposal to increase the contract upper limit by \$377,492.00, subject to the approval of the General Counsel. The Chairman or the Executive Director is authorized to execute the Agreement and the Chief of Finance is authorized to issue warrants in payment thereof.

Approved by:	K
** *	Chairman

#### **Background**

The Illinois State Toll Highway Authority (the "Tollway"), pursuant to Resolution No. 19897 approved February 28, 2013 entered into an Agreement with V3 Companies of Illinois, Ltd. / T.Y. Lin International Great Lakes, Inc. (JV) on Contract I-12-4082 for Construction Management Services for I-290 / IL Route 53 Ramps and Corridor Construction Management Services, on the Illinois Route 390 Tollway.

Per Tollway request, V3 Companies of Illinois, Ltd. / T.Y. Lin International Great Lakes, Inc. (JV) has submitted a proposal to provide Supplemental Construction Management for Contract I-12-4082, increasing the contract upper limit by \$1,200,000.00, from \$30,108,000.00 to \$31,308,000.00. It is necessary and in the best interest of the Tollway to accept the proposal from V3 Companies of Illinois, Ltd. / T.Y. Lin International Great Lakes, Inc. (JV).

## **Resolution**

The Chief Engineer is authorized to negotiate a Supplemental Agreement with V3 Companies of Illinois, Ltd. / T.Y. Lin International Great Lakes, Inc. (JV) consistent with the aforementioned proposal to increase the contract upper limit by \$1,200,000.00, subject to the approval of the General Counsel. The Chairman or the Executive Director is authorized to execute the Agreement and the Chief of Finance is authorized to issue warrants in payment thereof.

Approved by: Chairman

#### **Background**

The Illinois State Toll Highway Authority (the "Tollway"), pursuant to Resolution No. 20214 approved January 23, 2014 entered into an Agreement with Infrastructure Engineering, Inc. on Contract RR-13-5681 for Design Upon Request, Systemwide.

Per Tollway request, Infrastructure Engineering, Inc. has submitted a proposal to provide Supplemental Design Services for Contract RR-13-5681, increasing the contract upper limit by \$750,000.00, from \$3,999,969.56 to \$4,749,969.56. It is necessary and in the best interest of the Tollway to accept the proposal from Infrastructure Engineering, Inc.

#### **Resolution**

The Chief Engineer is authorized to negotiate a Supplemental Agreement with Infrastructure Engineering, Inc. consistent with the aforementioned proposal to increase the contract upper limit by \$750,000.00, subject to the approval of the General Counsel. The Chairman or the Executive Director is authorized to execute the Agreement and the Chief of Finance is authorized to issue warrants in payment thereof.

Approved by: Chairman

#### **Background**

The Illinois State Toll Highway Authority (the "Tollway"), pursuant to Resolution No. 20217 approved January 23, 2014 entered into an Agreement with Accurate Group, Inc. on Contract RR-13-5682 for Construction Management Services for Construction Management Upon Request, Systemwide.

Per Tollway request, Accurate Group, Inc. has submitted a proposal to provide Supplemental Construction Management Services for Contract RR-13-5682, increasing the contract upper limit by \$168,380.20, from \$5,285,000.00 to \$5,453,380.20. It is necessary and in the best interest of the Tollway to accept the proposal from Accurate Group, Inc.

#### **Resolution**

The Chief Engineer is authorized to negotiate a Supplemental Agreement with Accurate Group, Inc. consistent with the aforementioned proposal to increase the contract upper limit by \$168,380.20, subject to the approval of the General Counsel. The Chairman or the Executive Director is authorized to execute the Agreement and the Chief of Finance is authorized to issue warrants in payment thereof.

Approved by:		
	Chairman	

#### **Background**

The Illinois State Toll Highway Authority (the "Tollway"), pursuant to Resolution No. 20884 approved on November 19, 2015, entered into an Agreement for Contract No. I-14-5700 with Lorig Construction Company for Crossroad Bridge Reconstruction and Widening on the Jane Addams Memorial Tollway (I-90) at Milepost 24.5 (Tripp Road) and Milepost 27.9 (Spring Center Road). This extra work order provides for modifications to the Spring Center Road Bridge which is being reconstructed to accommodate the widening of the I-90 mainline in the amount of \$395,000.00.

# **Resolution**

The Extra Work Order in the amount of \$395,000.00, and the commensurate increase in the upper limit of compensation on Contract No. I-14-5700, is approved and the Chief of Finance is authorized to issue and deliver warrants in payment thereof.

Approved by: Chairman

# **Background**

Resolutions 20894, 20227, 19882, and 19584, authorized acquisition of needed parcels and expenditures up to \$360,000,000.00 for any and all land acquisition fees and costs needed for the Elgin O'Hare Western Access Project, Project No. I-11-4011. Resolution 21094, as preceded by Resolutions 21048, 21027, 21002, 20976, 20941, 20863, 20836, 20772, 20712, 20652, 20586, 20493, 20445, 20395, 20368, 20340, 20317, 20273, 20191, 20157, 20130, 20086, 20048, 20018 and 19986 identified specific parcels that were required for Tollway purposes. Resolution 21094 must be further amended to identify and add additional parcels and to provide Land Acquisition the authority to acquire all needed parcels necessary for the Elgin O'Hare Western Access Project; including fee title, permanent easements, temporary easements and access control relative to said Project. Pursuant to ISTHA v. DiBenedetto, 275 Ill. App 3d 400, 404 (1<sup>st</sup> Dist., 1995), the Tollway is required to reasonably describe the real property that may need to be acquired by eminent domain. This Resolution, amending Resolution 21094, identifies additional parcels and satisfies this requirement.

## **Resolution**

Acquisition is authorized for any and all needed real property and interests in real estate and includes but is not limited to the Identified Parcels listed herein on Exhibit "A" ("Identified Parcels") which is attached hereto and incorporated herein by this reference. These acquisitions are necessary and convenient to secure all needed real property and the interests in real estate. The Tollway's Engineering Department by and through its Land Acquisition Manager, together with authorized employees, vendors and agents are authorized to acquire all real estate interests and to spend sums up to an amount not to exceed \$360,000,000.00 to pay for any and all land acquisition fees and costs including, but not limited to, consideration, settlements, purchase price, fees, costs, closing costs, appraisers, negotiators,

# **Resolution – Continued**


surveyors, close and make deposits to close in escrow, title work, title insurers, agents, owners, relocation expenses, relocation benefits, relocation costs, Special Assistant Attorneys General, payment of preliminary just compensation, damages and all such other experts retained for the purpose of acquiring all needed real property and interests in real estate, as well as final just compensation and to pay any and all such other acquisition costs, fees and expenses.

In the event all or the part of the Parcels identified on Exhibit "A" cannot with reasonable diligence be purchased via negotiations, administrative documentation, or settlement then upon the recommendation of the Land Acquisition Manager, and the General Counsel, the Land Acquisition Unit and the Legal Department are authorized and directed to retain the services of Special Assistant Attorneys General to acquire those needed Identified Parcels by instituting and proceeding to acquire said Identified Parcels by eminent domain in the name of the Tollway.

The Executive Director, or the Chief of Staff and/or the Land Acquisition Manager, subject to form and constitutionality approval of the General Counsel, state and federal law and then existing Land Acquisition policies and procedures are authorized to enter into and execute any real estate contract for the acquisition or conveyance of all needed real estate for the Project; the Land Acquisition unit is authorized to acquire and purchase property by and through escrow closings with its approved title insurance vendors; the Chief of Finance is authorized to issue warrants from time to time to pay for any and all land acquisition fees and costs including but not limited to purchase price, acquisition fees, costs, closing costs, appraisers, negotiators, surveyors, title insurers, deposit preliminary just compensation amounts, deposit sums to close in escrow, agents, relocation costs, Special Assistant Attorneys General and all such other experts retained for the purpose of acquiring all real estate needed for the project as well as the Identified Parcels and for the payment of preliminary just compensation as well as final just

# **Resolution – Continued**

compensation to the owners of said Identified Parcels and to pay any and all such other acquisition costs and expenses, not to exceed the sum of \$360,000,000.00.



# **Resolution – Continued- Exhibit 'A'**

# **PROJECT: I-11-4011- IDENTIFICATION OF PARCELS**

# **ELMHURST INTERCHANGE AND EOWA**

Elmhurst Road Interchange	PREVIOUSLY IDENTIFIED
PARCEL NUMBER	COOK COUNTY PIN NUMBER/OR DESCRIPTION
NW-7A-12-001	08-25-302-001
NW-7A-12-002	08-25-300-001
NW-7A-12-008	08-25-100-006, 08-25-101-004, 08-25-101-005, 08-25-102-015, 08-25-102-017, 08-25-103-004, 08-25-100-005, 08-25-101-003
NW-7A-12-010	08-24-304-015
NW-7A-12-011	08-24-304-005, 08-25-304-006
NW-7A-12-013	08-24-304-002, 08-24-304-003, 08-24-304-004, 08-24-304-009, 08-24-304-010, 08-24-304-013, 08-24-304-014
NW-7A-12-016	08-24-304-001
NW-7A-12-018	08-26-411-008, 08-26-411-006 & 08-26-411-010
NW-7A-12-019	08-26-411-009, 08-26-411-013
NW-7A-12-021	08-26-401-038
NW-7A-12-022	08-26-401-031
NW-7A-12-023	08-26-401-030 & 08-26-401-039
NW-7A-12-034	08-26-201-030
NW-7A-12-035	08-26-201-018
NW-7A-12-036	08-26-201-024
NW-7A-12-037	08-23-402-012
NW-7A-12-038	08-23-402-014
NW-7A-12-039	08-23-402-004, 08-23-402-005, 08-23-402-006, 08-23-402-013
NW-7A-12-040	08-26-401-024, 08-26-401-037, 08-26-401-040 & 08-26-400-009
NW-7A-12-041	08-24-303-012
NW-7A-12-043	08-24-303-011
NW-7A-12-044	08-24-303-025 & 08-24-303-026
NW-7A-12-050	08-24-302-021 & 08-24-302-022

Elmhurst Road Interchange	PREVIOUSLY IDENTIFIED
PARCEL NUMBER	COOK COUNTY PIN NUMBER/OR DESCRIPTION
NW-7A-12-051	08-24-302-023
NW-7A-12-055	08-26-201-027
NW-7A-12-058	08-26-201-009
NW-7A-12-059	08-26-201-008
NW-7A-12-060	08-26-201-006 & 08-26-201-007
NW-7A-12-064	08-23-402-009
NW-7A-12-900	That part of Landmeier Road, as dedicated per the Plat of O'Hare International Center for Business located in the east half of the southeast quarter of section 25, township 41 north, range 11
NW-7A-12-005	08-25-102-011, 08-25-102-016 08-25-102-018, 08-25-103-005
NW-7A-12-033	08-26-201-031
NW-7A-12-025	08-26-200-016, 08-26-200-017, 08-26-201-023
NW-7A-12-032	08-26-201-015 & 08-26-201-025
NW-7A-12-071	COMMENCING AT THE NORTHWEST CORNER OF THE SOUTHWEST QUARTER OF SAID SECTION 25; THENCE SOUTH 00 DEGREES 53 MINUTES 43 SECONDS EAST, ON THE WEST LINE OF THE SOUTHWEST QUARTER OF SAID SECTION 25, 1333.39 FEET TO THE SOUTH LINE OF THE NORTHWEST QUARTER OF THE SOUTHWEST QUARTER OF SAID SECTION 25, SAID POINT ALSO BEING THE POINT OF BEGINNING; THENCE NORTH 88 DEGREES 48 MINUTES 52 SECONDS EAST, ON SAID SOUTH LINE, 65.00 FEET; THENCE SOUTH 00 DEGREES 53 MINUTES 43 SECONDS EAST, ON A LINE 65.00 FEET PERPENDICULARLY DISTANT FROM AND PARALLEL WITH SAID WEST LINE, 24.96 FEET TO THE NORTH LINE OF THE SOUTH 40 ACRES OF THE WEST HALF OF THE SOUTHWEST QUARTER OF SAID SECTION 25; THENCE SOUTH 88 DEGREES 39 MINUTES 58 SECONDS WEST, ON SAID NORTH LINE, 65.00 FEET TO THE WEST LINE OF SAID SOUTHWEST QUARTER; THENCE NORTH 00 DEGREES 53 MINUTES 43 SECONDS WEST, ON SAID WEST LINE, 25.13 FEET TO THE POINT OF BEGINNING

Parcel	PIN NUMBER/OR DESCRIPTION	County
EO-1A-12-003	07-34-402-020	Cook
EO-1A-12-004	07-34-407-008	Cook
EO-1A-12-005	07-34-407-009	Cook
EO-1A-12-006	07-34-407-010	Cook
EO-1A-12-007	07-34-407-011	Cook
EO-1A-12-008	07-34-407-012	Cook
EO-1A-12-018	07-34-401-021 07-34-401-022	Cook
EO-1A-12-021	02-01-200-031 02-01-200-032	DuPage
EO-1A-12-023	02-01-400-018	DuPage
EO-1A-12-024	03-06-300-009	DuPage
EO-1A-12-036	07-34-400-025 07-34-400-026	Cook
EO-1A-12-037	07-34-401-013 07-34-400-019 07-34-402-030 07-34-402-024	Cook
EO-1A-12-045	02-01-200-034	DuPage
EO-1A-12-046	02-01-200-035	DuPage
EO-1A-12-047	02-01-200-036	DuPage
EO-1A-12-048	03-06-100-008 03-06-200-001	DuPage
EO-1A-12-049	03-06-100-009 03-06-200-011	DuPage
EO-1A-12-900	That part of Hamilton Parkway in Hamilton Lakes Commerce Center Subdivision in the northeast quarter of section 1, township 40 north, range 10	DuPage

Parcel	PIN NUMBER/OR DESCRIPTION	County
EO-1A-12-901	That part of a public street lying east of block 8 in unit 2 - the Itasca Industrial Development of the Central Manufacturing District, in section 1, township 40 north, range 10	DuPage
EO-1A-12-902	03-06-300-010	DuPage
EO-1B-12-002	03-06-403-054	DuPage
EO-1B-12-149	03-06-402-008	DuPage
EO-1B-12-150	03-06-402-007	DuPage
EO-1B-12-151	03-06-403-055	DuPage
EO-1B-12-162	03-07-205-015	DuPage
EO-1B-12-163	03-07-217-002	DuPage
EO-1B-12-164	03-07-203-009	DuPage
EO-1B-12-165	03-07-203-010	DuPage
EO-1B-12-166	03-07-217-004 & 03-07-203-003	DuPage
EO-1B-12-167	03-07-217-005 & 03-07-203-004	DuPage
EO-1B-12-168	03-07-217-006 & 03-07-203-005	DuPage
EO-1B-12-169	03-07-217-007 & 03-07-203-006	DuPage
EO-1B-12-170	03-07-217-008 & 03-07-203-007	DuPage
EO-1B-12-171	03-07-217-009	DuPage
EO-1B-12-172	03-07-217-010	DuPage
EO-1B-12-173	03-07-204-002 & 03-07-217-011	DuPage
EO-1B-12-174	03-07-204-003 & 03-07-217-012	DuPage
EO-1B-12-175	03-07-204-004 & 03-07-217-013	DuPage
EO-1B-12-176	03-07-204-005 & 03-07-217-014	DuPage
EO-1B-12-177	03-07-204-006 & 03-07-217-015	DuPage

Parcel	PIN NUMBER/OR DESCRIPTION	County
EO-1B-12-178	03-07-204-007 & 03-07-217-016	DuPage
EO-1B-12-179	03-07-204-008 & 03-07-217-017	DuPage
EO-1B-12-180	03-07-204-009 & 03-07-217-018	DuPage
EO-1B-12-181	03-07-217-019	DuPage
EO-1B-12-182	03-07-217-021 & 03-07-217-022	DuPage
EO-1B-12-903	That part of Clover Ridge Lane lying within Clover Ridge Subdivision of part of the southeast quarter of section 6, township 40 north, range 11	DuPage
EO-1A-12-026	03-06-101-015 & 03-06-201-005	DuPage
EO-1B-12-004	03-05-404-003	DuPage
EO-1B-12-005	03-05-404-002	DuPage
EO-1B-12-007	03-05-404-032	DuPage
EO-1B-12-008	03-05-405-030	DuPage
EO-1B-12-011	03-05-405-021	DuPage
EO-1B-12-012	03-05-405-027	DuPage
EO-1B-12-013	03-05-405-028 & 03-05-405-029	DuPage
EO-1B-12-075	03-05-309-001	DuPage
EO-1B-12-078	03-05-300-018	DuPage
EO-1B-12-081	03-05-400-002	DuPage
EO-1B-12-083	03-05-200-028	DuPage
EO-1B-12-084	03-05-400-003	DuPage
EO-1B-12-146	03-05-302-054	DuPage
EO-1B-12-155	03-05-302-073	DuPage
EO-1B-12-156	03-05-403-007, 03-05-403-008 & 03-05-302-072	DuPage
EO-1A-12-058	03-06-400-012, 03-06-400-011, 03-06-400-004	DuPage

Parcel	PIN NUMBER/OR DESCRIPTION	County
EO-1A-12-061	03-06-300-005, 03-06-400-002	DuPage
EO-1B-12-079	03-05-101-017	DuPage
EO-1B-12-091	03-05-402-004	DuPage
EO-1B-12-014	03-04-302-010	DuPage
EO-1B-12-095	03-05-402-011	DuPage
EO-1B-12-152	03-05-313-001 thru 03-05-313-188, 03-05-301-063	DuPage
EO-1B-12-153	03-05-313-001 thru 03-05-313-188, 03-05-301-063	DuPage
EO-1B-12-154	03-05-313-001 thru 03-05-313-188, 03-05-301-063	DuPage
EO-1B-12-904	That part of Park Boulevard as shown on the plat of dedication for parts of a public street to be known as Park Boulevard, being part of sections 5 and 6 in township 40 north, range 11	DuPage
EO-1B-12-908	That part of Prospect Avenue as shown on the plat of Grant to the Village of Itasca, being part of the southwest quarter of section 4 and northwest quarter of section 9, township 40 north, range 11	DuPage
EO-1B-12-062	03-02-401-005	DuPage
EO-1B-12-063	03-02-401-006	DuPage
EO-1B-12-064	03-02-401-002 & 03-11-200-002	DuPage
EO-1B-12-066	03-11-200-006	DuPage
EO-1B-12-068	03-11-202-012 & 03-11-202-013	DuPage
EO-1B-12-069	03-11-202-046	DuPage
EO-1B-12-070	03-11-202-043	DuPage
EO-1B-12-101	03-04-301-009	DuPage
EO-1B-12-102	03-04-101-022	DuPage

Elgin O'Hare Western Access		PREVIOUSLY IDENTIFIED		
Parcel		PIN NUMBER/OR DESCRIPTION	County	
EO-1B-12-086		03-05-200-034, 03-05-200-035	DuPage	
EO-1B-12-098		That part of lot 8 in Addison Township Supervisor's Assessment Plat No. 15, being part of the east half of Section 5 Township 40 north, Range 11	DuPage	
EO-1B-12-183		03-05-404-004	DuPage	
EO-1B-12-067		03-11-202-036	DuPage	
EO-1B-12-085		03-05-200-030	DuPage	
EO-1B-12-134		03-02-400-001	DuPage	
EO-1B-12-135		03-02-400-029	DuPage	
EO-1B-12-905	SHOWI NO. 2 II	PART OF ARLINGTON HEIGHTS ROAD AS N ON CHANCELLORY ASSESSMENT PLAT N SECTION 5 AND THE EAST HALF OF SECTION TOWNSHIP 40 NORTH, RANGE 11	DuPage	
EO-1B-12-920	AVENU SOUTH	PART OF LOT 3 IN LUEHRING'S LAWRENCE JE GARDENS, A SUBDIVISION OF PART OF THE EAST QUARTER OF SECTION 5, TOWNSHIP 40 I, RANGE 11	DuPage	
EO-1B-12-921	AVENU SOUTH	PART OF LOT 2 IN LUEHRING'S LAWRENCE JE GARDENS, A SUBDIVISION OF PART OF THE EAST QUARTER OF SECTION 5, TOWNSHIP 40 I, RANGE 11	DuPage	
EO-1B-12-025	03-04-40	06-027	DuPage	
EO-1B-12-099	03-05-40	02-012, 03-04-300-004, 03-04-300-005	DuPage	
EO-1B-12-912	AS PAR RESUBI QUART NORTH 40 NOR MERIDI OF OUT ACCOR	PART OF A.E.C. DRIVE AS DEDICATED T OF FOREST CREEK UNIT 4, BEING A DIVISION IN PART OF THE SOUTHEAST ER OF SECTION 4 AND PART OF THE EAST QUARTER OF SECTION 9, TOWNSHIP TH, RANGE 11, EAST OF THE THIRD PRINCIPAL (AN, ALSO BEING A RESUBDIVISION OF PART C-LOTS A AND B, IN FOREST CREEK UNIT 2, ALL DING TO THE PLAT THEREOF RECORDED JULY AS DOCUMENT NUMBER R1984-053434	DuPage	

Elgin O'Hare Western Access PREVIOUSLY IDENTIFIED			
Parcel	PIN NUMBER/OR DESCRIPTION	County	
EO-1B-12-927	THAT PART OF ARLINGTON HEIGHTS ROAD AS SHOWN ON CHANCELLORY ASSESSMENT PLAT NO. 2 IN SECTION 5 AND THE EAST HALF OF SECTION 6, ALL TOWNSHIP 40 NORTH, RANGE 11 EAST OF THE THIRD PRINCIPAL MERIDIAN, ACCORDING TO THE PLAT THEREOF RECORDED AS DOCUMENT R92-254005 ON DECEMBER 30, 1992, ALSO THAT PART OF ARLINGTO HEIGHTS ROAD AS DESCRIBED IN THE DEDICATION DEED RECORD FEBRUARY 9, 1939 AS DOCUMENT R1939-396978		
WA-1D-12-041	12-19-400-159	Cook	
WA-1D-12-103	12-19-400-121	Cook	
EO-1B-12-024	03-04-402-021	DuPage	
EO-1B-12-038	03-03-304-021	DuPage	
EO-1B-12-105	03-04-301-002	DuPage	
EO-1B-12-907	THAT PART OF PARKSIDE AVENUE AS SHOWN ON LUEHRING'S LAWRENCE AVENUE GARDENS, A SUBDIVISION OF PART OF THE SOUTHEAST QUARTER OF SECTION 5, TOWNSHIP 40 NORTH, RANGE 11	DuPage	
EO-1B-12-911	THAT PART OF MITTEL DRIVE AS DEDICATED AS PART OF FOREST CREEK UNIT 3, BEING A RESUBDIVISION IN PART OF THE NORTHWEST QUARTER OF SECTION 9 AND PART OF THE SOUTH HALF OF SECTION 4, TOWNSHIP 40 NORTH, RANGE 11, EAST OF THE THIRD PRINCIPAL MERIDIAN, ACCORDING TO THE PLAT THEREOF RECORDED DECEMBER 8, 1983 AS DOCUMENT NUMBER R1983-090012	DuPage	
EO-1B-12-913	THAT PART OF CENTRAL AVENUE AS DEDICATED AS PART OF KLEFSTAD'S WOODDALE INDUSTRIAL PARK UNIT ONE, BEING A SUBDIVISION IN SECTIONS 3 AND 10, TOWNSHIP 40 NORTH, RANGE 11, EAST OF THE THIRD PRINCIPAL MERIDIAN, IN THE VILLAGE OF WOODDALE, ACCORDING TO THE PLAT THERE RECORDED MARCH 22, 1973 AS DOCUMENT NUMBER R73-15596	DuPage DF	
EO-1B-12-915	THAT PART OF SIVERT DRIVE AS DEDICATED AS PART OF KLEFSTAD'S WOODDALE INDUSTRIAL PARK UNIT ONE, BEING A SUBDIVISION IN SECTIONS 3 AND 10, TOWNSHIP 40 NORTH, RANGE 11, EAST OF THE THIRD PRINCIPAL MERIDIAN, IN THE VILLAGE OF WOODDALE, ACCORDING TO THE PLAT THEREOF RECORDED MARC 1973 AS DOCUMENT NUMBER R1973-15596	DuPage CH 22,	

Parcel	PIN NUMBER/OR DESCRIPTION	County
EO-1B-12-917	THAT PART LIVELY BOULEVARD AS DEDICATED AS PART OF KLEFSTAD'S WOODDALE INDUSTRIAL PARK UNIT ONE,	DuPage
	BEING A SUBDIVISION IN SECTIONS 3 AND 10, TOWNSHIP 40 NORTH, RANGE 11, EAST OF THE THIRD PRINCIPAL MERIDIAN,	
	IN THE VILLAGE OF WOODDALE, ACCORDING TO THE PLAT	
	THEREOF RECORDED MARCH 22, 1973 AS DOCUMENT NUMBER R1973-15596	
EO-1B-12-918	THAT PART DILLON DRIVE AS DEDICATED AS PART OF O'HARE - THORNDALE CENTER FOR BUSINESS, BEING A RESUBDIVISION IN CHARLES BOESCHE'S DIVISION IN SECTIONS 3 AND 10, TOWNSHIP 40 NORTH, RANGE 11, EAST OF THE THIRD PRINCIPAL MERIDIAN, ACCORDING TO THE PLAT OF RESUBDIVIS THEREOF RECORDED NOVEMBER 15, 1984 AS DOCUMENT NUMBE R1984-092708	
EO-1B-12-919	THAT PART EDGEWOOD AVENUE AS DEDICATED AS PART OF THORNDALE BUSINESS PARK IN WOOD DALE, BEING A RESUBDIVISION OF PART OF THE SOUTHEAST QUARTER OF SECTI 3, TOWNSHIP 40 NORTH, RANGE 11, EAST OF THE THIRD PRINCIPA MERIDIAN, ACCORDING TO THE PLAT THEREOF RECORDED JANU 1984 AS DOCUMENT NUMBER R1984-004337	L
TW-7-12-002	15-06-100-011, 15-06-100-033	Cook
TW-7-12-025	03-36-400-004, 03-36-400-005	DuPage
WA-1D-12-031	12-19-100-061	Cook
WA-1D-12-086	12-20-300-081, 12-20-300-082	Cook
WA-1D-12-104	12-19-400-120	Cook
EO-1B-12-133	03-02-303-008, 03-02-303-010	DuPage
WA-1D-12-060	12-19-100-122	Cook
WA-1D-12-083	12-19-300-015	Cook
WA-1D-12-084	12-19-300-018	Cook
WA-1D-12-085	12-19-300-013	Cook
WA-3D-12-047	08-36-200-003, 08-36-200-004, 08-36-200-005, 08-36-200-006	Cook
EO-1B-12-053	03-02-301-019	DuPage
EO-1B-12-056	03-02-301-017	DuPage

Elgin O'Hare Western Access	PREVIOUSLY IDENTIFIED	
Parcel	PIN NUMBER/OR DESCRIPTION	County
EO-1B-12-121	03-03-400-019	DuPage
EO-1B-12-123	03-03-400-028	DuPage
EO-1B-12-033	03-03-302-035, 03-04-403-005, 03-04-403-006	DuPage
EO-1B-12-058	03-02-301-007	DuPage
EO-1B-12-126	03-02-300-019	DuPage
WA-1D-12-011	12-19-400-151	Cook
EO-1B-12-059	03-02-302-005	DuPage
EO-1B-12-106	03-04-400-011	DuPage
EO-1B-12-131	03-02-303-011, 03-02-303-012, 03-02-400-036, 03-02-400-037	DuPage
EO-1B-12-184	03-02-302-006	DuPage
EO-1B-12-185	03-02-304-010, 03-02-304-011	DuPage
WA-1D-12-010	12-19-400-049	Cook
WA-3D-12-048	08-36-200-018, 08-36-200-011, 08-36-200-019, 08-36-200-017	Cook
NW-7B-12-004	08-25-400-007	Cook
EO-1B-12-107	03-04-400-007	DuPage
EO-1B-12-932	THAT PART OF LOT 9 IN THORNDALE DISTRIBUTION PARK IN BENSENVILLE, UNIT NO. 2, BEING A SUBDIVISION OF PART OF THE SOUTH HALF OF SECTION 2, TOWNSHIP 40 NORTH, RANGE 11 EAST OF THE THIRD PRINCIPAL MERIDIAN	DuPage
EO-1B-12-933 WA-1D-12-006	THAT PART OF LOT 8 IN THORNDALE DISTRIBUTION PARK IN BENSENVILLE, UNIT NO. 2, BEING A SUBDIVISION OF PART OF THE SOUTH HALF OF SECTION 2, TOWNSHIP 40 NORTH, RANGE 11 EAST OF THE THIRD PRINCIPAL MERIDIAN 12-19-400-119	DuPage Cook

Parcel	PIN NUMBER/OR DESCRIPTION	County
WA-1D-12-007	12-19-400-117, 12-19-400-167	Cook
WA-1D-12-012	12-19-400-084, 12-19-400-104	Cook
WA-1D-12-014	12-19-400-056	Cook
WA-1D-12-015	12-19-400-150	Cook
WA-1D-12-016	12-19-400-152	Cook
WA-1D-12-080	12-19-400-079	Cook
WA-1D-12-107	12-19-400-168	Cook
WA-1D-12-108	12-19-400-102	Cook
EO-1B-12-029	03-04-406-023	DuPage
EO-1B-12-129	03-02-304-012, 03-02-300-022	DuPage
EO-1B-12-930	THAT PART OF SUPREME DRIVE AS SHOWN ON THORNDALE DISTRIBUTION PARK IN BENSENVILLE UNIT NO. 2, BEING A SUBDIVISION OF PART OF THE SOUTH HALF OF SECTION 2, TOWNSHIP 40 NORTH, RANGE 11 EAST OF THE THIRD PRINCIPAL MERIDIAN, ACCORDING TO THE PLAT THEREOF RECORDED AS DOCUMENT R1977-102030 ON NOVEMBER 7, 1977	DuPage
NW-7A-12-101	08-36-102-001	Cook
WA-1D-12-048	03-13-406-001, 03-13-403-002, 03-13-509-003	DuPage
EO-1B-12-031	03-04-406-029, 03-04-406-030	DuPage
EO-1B-12-189	03-04-406-028	DuPage
EO-1B-12-928	THAT PART OF THOMAS DRIVE AS SHOWN ON THORNDALE DISTRIBUTION PARK IN BENSENVILLE, UNIT NO. 8, BEING A RESUBDIVISION OF PART OF THE SOUTHEAST QUARTER OF SECTION 2, TOWNSHIP 40 NORTH, RANGE 11 EAST OF THE THIRD PRINCIPAL MERIDIAN, ACCORDING TO THE PLAT THEREOF RECORDED AS DOCUMENT R1987-006314 ON JANUARY 14, 1987 IN DUPAGE COUNTY, ILLINOIS	DuPage
WA-1D-12-004	12-19-400-078	Cook

Parcel	PIN NUMBER/OR DESCRIPTION	County
WA-1D-12-009	12-19-400-019, 12-19-400-063	Cook
WA-1D-12-046	03-13-509-003	DuPage
WA-1D-12-066	12-19-200-002, 12-18-501-001, 12-18-400-015-6001, 12-18-400-019, 12-18-201-015, 12-20-100-028	Cook
WA-2D-12-191	03-12-509-001	DuPage
EO-1B-12-051	03-03-403-013	DuPage
TW-7-12-003	12-31-301-019	Cook
TW-7-12-026	03-36-206-040	DuPage
WA-1D-12-044	03-13-504-012	DuPage
WA-1D-12-068	12-18-400-014, 12-18-500-006	Cook
EO-1B-12-130	03-02-303-013	DuPage
NW-7A-12-088	08-36-100-004	Cook
NW-7A-12-089	08-36-100-005, 08-36-100-009	Cook
NW-7A-12-090	08-36-100-006	Cook
NW-7A-12-091	08-36-100-011	Cook
NW-7A-12-092	08-36-100-012	Cook
NW-7A-12-093	08-36-100-013	Cook
NW-7A-12-094	08-36-100-016	Cook
NW-7A-12-095	08-36-100-019	Cook
NW-7A-12-096	08-36-101-008	Cook
NW-7A-12-097	08-36-101-029, 08-36-101-030	Cook
NW-7A-12-100	08-36-101-023, 08-36-101-024, 08-36-101-028	Cook
NW-7A-12-102	08-36-102-002, 08-36-102-028, 08-36-102-029 08-36-102-030, 08-36-102-036, 08-36-102-037	Cook
NW-7A-12-103	08-36-102-027	Cook

Parcel	PIN NUMBER/OR DESCRIPTION	County
NW-7A-12-105	08-36-102-022, 08-36-102-033, 08-36-102-034 08-36-102-035, 08-36-102-042	Cook
NW-7A-12-110	08-36-100-008	Cook
NW-7A-12-112	08-36-100-019	Cook
TW-7-12-004	12-31-301-028	Cook
TW-7-12-040	A STRIP OF LAND BETWEEN THE EAST RIGHT OF WAY LINE OF COUNTY LINE ROAD/MT. PROSPECT ROAD AND THE WEST RIGHT OF WAY LINE OF I-294	Cook
TW-7-12-902	A STRIP OF LAND BETWEEN THE EAST RIGHT OF WAY LINE OF COUNTY LINE ROAD/MT. PROSPECT ROAD AND THE WEST RIGHT OF WAY LINE OF I-294	Cook
TW-7-12-903	A STRIP OF LAND BETWEEN THE EAST RIGHT OF WAY LINE OF COUNTY LINE ROAD/MT. PROSPECT ROAD AND THE WEST RIGHT OF WAY LINE OF I-294	DuPage
WA-3D-12-064	08-25-301-006	Cook
WA-3D-12-065	08-25-301-007, 08-25-301-007, 08-25-301-008 08-25-301-009, 08-25-301-010, 08-25-301-011	Cook
NW-7A-12-017	08-26-411-002	Cook
NW-7A-12-073	08-25-301-005	Cook
NW-7A-12-076	08-26-409-007, 08-26-409-008 08-26-409-009, 08-26-409-017	Cook
NW-7A-12-081	08-26-410-002, 08-35-201-003	Cook
NW-7A-12-082	08-26-411-003, 08-26-411-005	Cook
NW-7A-12-084	08-26-411-018	Cook
NW-7A-12-085	08-35-201-009	Cook
NW-7A-12-086	08-35-203-016, 08-35-203-019	Cook
NW-7A-12-099	08-36-101-027	Cook
NW-7A-12-111	08-26-410-001	Cook
NW-7A-12-113	08-35-201-012, 08-26-410-006	Cook

Parcel	PIN NUMBER/OR DESCRIPTION	County
WA-3D-12-054	08-36-201-011	Cook
WA-3D-12-079	09-30-300-051	Cook
WA-3D-12-080	09-30-300-050, 09-03-300-060	Cook
WA-3D-12-081	09-30-300-059	Cook
WA-1D-12-062	12-19-100-035, 12-19-100-001	Cook
TW-7-12-031	12-30-100-016-6001, 12-30-100-016-6002	Cook
WA-1D-12-001	12-19-500-006, 12-19-500-008	Cook
WA-1D-12-074	12-19-500-004, 12-18-500-006	Cook
WA-1D-12-081	12-18-300-012, 12-18-300-056 12-18-300-064, 12-18-300-065 12-18-300-066, 12-18-300-060, 12-18-300-044	Cook
WA-1D-12-092	03-13-510-001	DuPage
WA-2D-12-184	03-12-505-004, 03-01-505-004, 03-12-510-001	DuPage
WA-2D-12-216	03-12-100-002, 03-13-100-017, 03-13-100-021, 03-13-100-022 03-13-100-023, 03-13-100-024, 03-13-100-031 03-13-100-032 03-13-100-033, 03-13-100-037, 03-13-100-038, 03-13-100-040 03-13-100-041, 03-13-100-043, 03-13-100-042, 03-13-100-046 03-13-100-047, 03-13-100-039, 03-13-100-045, 03-13-100-048 03-12-510-001, 03-13-510-001, 03-13-100-009, 03-13-100-010	DuPage
WA-2D-12-218	03-01-504-001 08-36-500-021	DuPage Cook
WA-3D-12-002	08-36-300-007	Cook
WA-1D-12-022	03-24-201-013, 03-24-201-014	DuPage
WA-1D-15-001	12-19-100-036	Cook
WA-2D-12-195	03-01-509-001, 03-01-509-002, 03-01-100-003	DuPage
WA-3D-12-003	08-36-300-009, 08-36-300-012, 08-36-300-013	Cook
WA-3D-12-006	08-36-300-010	Cook
WA-3D-16-001	09-31-100-004	Cook

Elgin O'Hare Western Access	PREVIOUSLY IDENTIFIED	
Parcel	PIN NUMBER/OR DESCRIPTION	County
WA-1D-12-023	03-24-201-019	DuPage
WA-1D-12-024	03-24-201-020	DuPage
WA-1D-12-025	03-24-201-006, 03-24-201-015	DuPage
WA-1D-12-027	12-19-100-066	Cook
WA-1D-12-028	12-19-100-065	Cook
WA-1D-12-029	12-19-100-084	Cook
WA-1D-12-030	12-19-100-083	Cook
WA-1D-12-032	12-19-100-096	Cook
WA-1D-12-033	12-19-100-112-1001, 12-19-100-112-1002 12-19-100-112-1003, 12-19-100-112-1004 12-19-100-112-1005, 12-19-100-112-1006	Cook
WA-1D-12-034	12-19-100-038	Cook
WA-1D-12-035	12-19-100-019	Cook
WA-1D-12-037	12-19-100-026	Cook
WA-1D-12-109	12-19-100-078	Cook

Elgin O'Hare Western Access	ADDED IDENTIFIED PARCELS		
Parcel	PIN NUMBER/OR DESCRIPTION	County	
WA-1D-12-038	12-19-100-028	Cook	
WA-3D-12-011	08-36-102-046, 08-300-011	Cook	
WA-3D-16-900	THAT PART OF NORTHWEST QUARTER OF SAID SECTION 36, TOWNSHIP 41 NORTH, RANGE 11, EAST OF THE THIRD PRINCIPAL MERIDIAN, LYING SOUTH OF THE CENTERLINE OF HIGGINS ROAD	Cook	

# **Background**

The Illinois State Toll Highway Authority (the "Tollway") filed an eminent domain complaint in Cook County seeking fee title to 3.645 acres of commercial property (<u>ISTHA v. Virgo Investments in Properties, Inc. et al.</u>, 2015 L 050691). The property is located at Lake Street and North Avenue in Northlake, IL and is required for the Elgin O'Hare Western Access project. The parties have agreed to settle this matter for a total of \$1,237,500.

# **Resolution**

The proposed settlement in the amount of \$1,237,500 is determined to be fair and reasonable and the Land Acquisition Manager and General Counsel are authorized to prepare and execute all documents necessary to effectuate this settlement.

Approved by:		
	Chairman	

# **Background**

The Illinois State Toll Highway Authority (the "Tollway") has negotiated a proposed settlement regarding a claim involving an Ohio resident, David R. Clemmons who sustained personal injuries while travelling through a toll booth. As recommended by the Tollway's Legal Department, it is in the best interest of the Tollway to go forward with the settlement as a final resolution of the probable litigation claim presented by David R. Clemmons.

# **Resolution**

The settlement of the personal injury claim is approved. The General Counsel is authorized to finalize the settlement agreement consistent with the terms presented to the Board in executive session. The Chairman or the Executive Director and the General Counsel are authorized to execute any and all necessary documents to effectuate this settlement and resolve all adjunct legal matters, and the Chief of Hinance is authorized to issue warrants in payment thereof.

Approved by: Chairman

## **Background**

The Illinois State Toll Highway Authority (the "Tollway"), pursuant to Resolution No. 19745 approved July 26, 2012, authorized certain law firms to potentially provide the Tollway with legal services in connection with the Tollway's existing capital debt, new bond issues, and other upcoming financing initiatives; and

It is necessary and desirable for the Tollway to periodically select, from that previously authorized group, firms to be utilized for the next bond transaction(s).

# **Resolution**

The General Counsel is authorized to retain the firm of Chapman and Cutler as Bond Counsel, and the firm of Schiff Hardin LLP as Issuer's Counsel to provide the services described herein on the next planned 2016/17 new money transactions. Further, the Tollway is authorized to make the recommendation of the firm Pugh Jones & Johnson PC to serve as Underwriters' Counsel in such transaction.

The fee arrangements, exclusive of reasonable and necessary costs which may be appropriately reimbursed by the Tollway, for the described financing transaction(s) remain as follows:

# **Resolution - Continued**

Minimum	\$50,000	Maximum	\$180,000
	<u>\$ per \$1K par</u>	<u>Increment</u>	<u>Cumulative</u>
Up to \$100M	\$0.60	\$60,000	\$60,000
\$100-\$200M	\$0.40	\$40,000	\$100,000
\$200-\$300M	\$0.15	\$15,000	\$115,000
\$300-\$500M	\$0.15	\$30,000	\$145,000
\$500-\$700M	\$0.05	\$10,000	\$155,000
\$700-\$1000M	\$0.05	\$15,000	\$170,000

Bond Counsel Fee: Not to exceed the following:

ISSUER'S COUNSEL FEE: 50% of the Bond Counsel Fee. UNDERWRITER COUNSEL FEE: 80% of the Bond Counsel Fee.

The above fees are separate and apart from such standard Special Assistant Attorney General fees as may become applicable for the performance of other related legal services as described herein.

The Chairman, Executive Director, and/or General Counsel is authorized to execute any documents necessary to effectuate such legal representation subject to the approval of the Illinois Attorney General; and the Chief of Finance is authorized to issue warrants in payment thereof.

Approved by: Ćhairman