CENTRAL TRI-STATE TECHNICAL OUTREACH COMMITTEE

Rocco Zucchero, Chief of Planning Jeffrey J. Allen, P.E., Deputy Chief of Program Implementation April 28, 2023



INTRODUCTIONS

E

A Tollway

IN REMEMBERANCE





ALICE FITCH GALLAGHER MEMORIAL BRIDGE

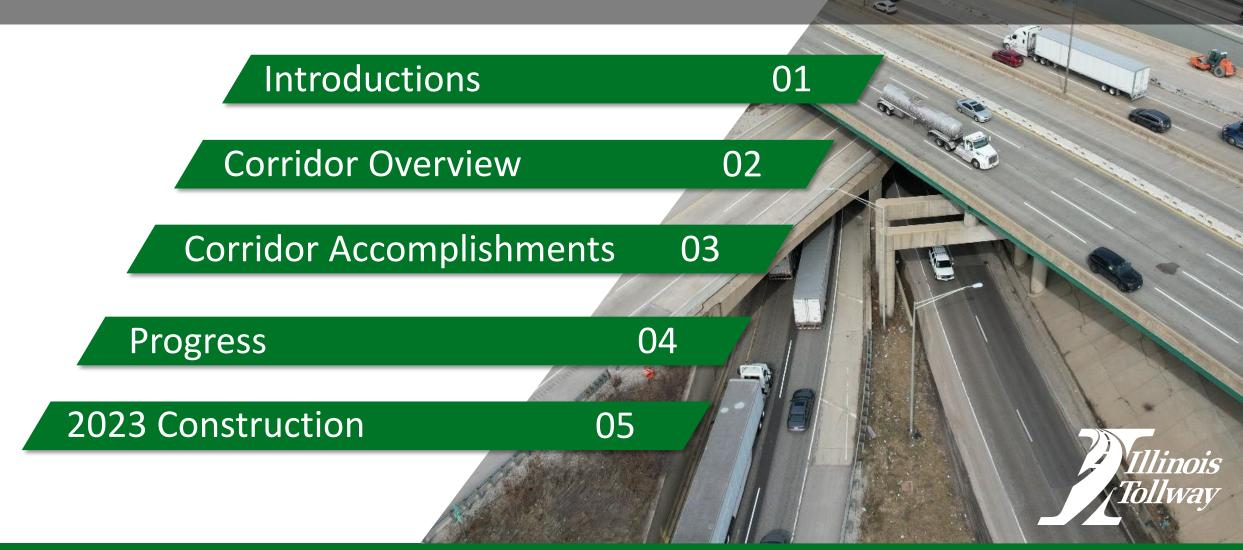


Alice Fitch Gallagher Memorial Bridge





AGENDA



CORRIDOR OVERVIEW

Mile Long Bridge


Presented by Jeffrey J. Allen and Rocco Zucchero on April 28, 2023

'Illinois Tollwav

CORRIDOR PLANNING COUNCIL

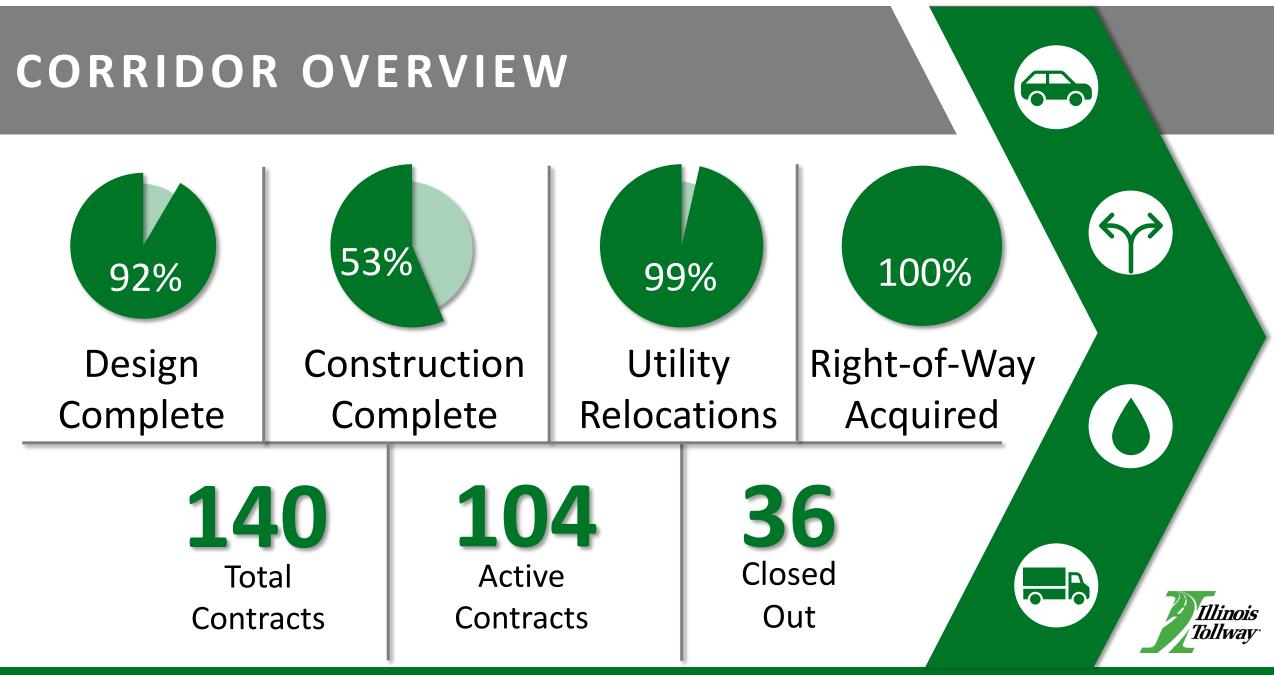


PRIORITIES



GUIDING PRINCIPLES

- Improve travel reliability, performance and access to support economic opportunity, increase mobility and continue growth in region
- Minimize the environmental impacts
- Support financially viable solutions in collaboration with partners
- Encourage an open and collaborative regional planning process to develop a regionally appropriate vision for the corridor
- Consider innovate solutions



CORRIDOR OVERVIEW



CTS Project Materials



589,604 cubic yards of concrete



52.5 million pounds of steel



727,835 tons of asphalt







18,254 linear feet of noise abatement wall



27 bridges worked

2022 CTS Project Progress

CORRIDOR ACCOMPLISHMENTS

Illinois Iollwav

Burlington Northern Santa Fe (BNSF) Railway Bridge

Presented by Jeffrey J. Allen and Rocco Zucchero on April 28, 2023

95TH STREET TO 1-55

4 mainline contracts (approx. 6.6 miles) complete or nearly complete:

- Opened new 5th lane:
 - Southbound I-55 to 95th Street (5 Miles)
 - Northbound 95th Street to 75th Street (4.5 Miles)
- Opened new 4th lane through the I-55 Interchange (1.5 Miles)

Reconstruction of bridge over I-55

Reconstruction and widening of 87th Street & Roberts Road

Completion of Mile Long Bridge



I-55 TO CERMAK AVENUE

Advance projects completed:

- Burlington Northern Santa Fe Railway Bridge Project
- Ramp A Bridge at I-55
- Ogden Avenue Bridge Rehabilitation
- 47th Street Pedestrian Bridge
- Plainfield Road Bridge
- Hinsdale Oasis removal
- Advance noise abatement walls where possible
- Box Culvert Construction
- Flagg Creek Sewer Relocation

4 mainline contracts (approx. 5.7 miles) started in 2023

S C O R E C A R D
Congestion Access
Flooding/Drainage Freight
Improve travel reliability, performance, access, economic opportunity, mobility and growth
Minimize environmental impacts
Support financially viable solutions
Encourage an open and collaborative regional planning process
Innovative solutions

CERMAK AVENUE TO ST. CHARLES ROAD

- St. Charles Road Interchange project complete
- Northbound Collector Distributor Road, advance contract complete
- Southbound advance work wrapping up in 2023
- Westbound I-290 to Lake Street (Ramp S) completed





ST. CHARLES ROAD TO BALMORAL AVENUE

- Opened new lanes from O'Hare Oasis to Balmoral Avenue
- Completed rehabilitation of Bensenville Yard Bridge
- Completed southbound pavement from Wolf Road to North Avenue (3 Miles)
- Ongoing construction between St. Charles Road and Wolf Road

SCORECARD



PROGRESS

Southbound 87th and Roberts Rd Bridge



-

PROGRESS CAN BE SEEN THROUGHOUT THE CORRIDOR





I-294 over UPRR Mainline Bridge



Southbound 5 Lanes Open at I-55







PROGRESS CAN BE SEEN THROUGHOUT THE CORRIDOR

I-294 Bridge over 87th Street and Roberts Road

Presented by Jeffrey J. Allen and Rocco Zucchero on April 28, 2023









2023-CONSTRUCTION

New Ramp from I-294 to Eastbound I-290

Presented by Jeffrey J. Allen and Rocco Zucchero on April 28, 2023

2023 CONSTRUCTION

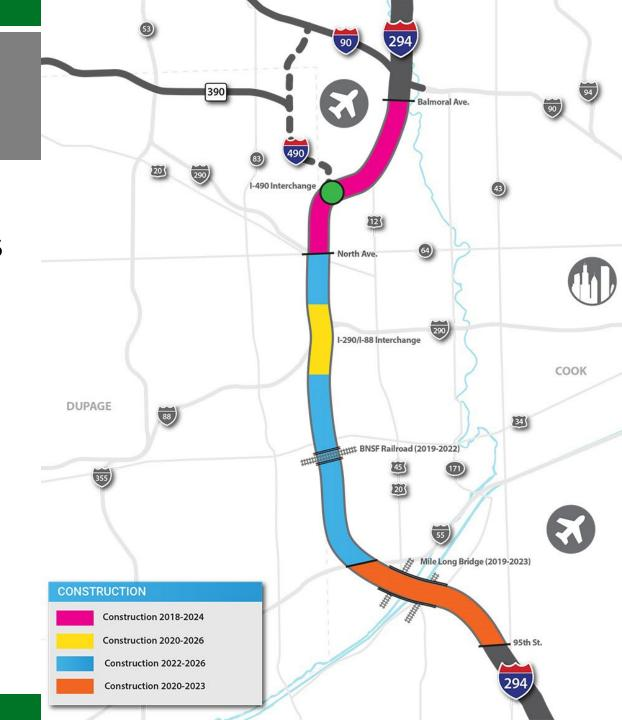
Mainline work scheduled for 2023

CTS Mainline Roadway widening and reconstruction:

- Completion of roadways and bridges 95th St to I-55
- 88th Street/Cork Avenue Interchange at I-294 reconstruction
- I-55 to Cermak Road
- I-290/I-88 Interchange at I-294 reconstruction
- St. Charles Road to Wolf Road
- I-294 southbound exit ramp to County Line Road/U.S. 20/IL-64
- Overlay contracts to come in 2023/2024


Scheduled Completions

- Mile Long Bridge Demolition
- Plainfield Road Bridge
- 87th Street/Roberts Road Bridge
- Mainline asphalt overlay LaGrange to 95th Street



CONSTRUCTION PROGRESS







I-290 / I-88 / I-294 Interchange





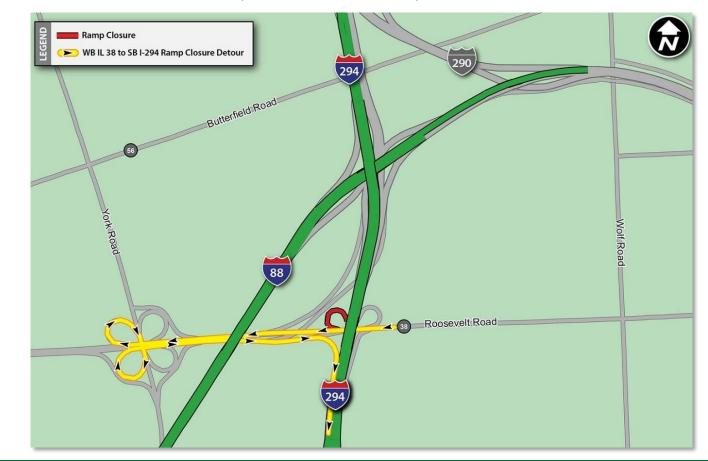
I-290/I-88 INTERCHANGE AT I-294 CURRENT DETOURS



Westbound I-290 to Northbound I-294



Westbound IL 38 (Roosevelt Road) to Southbound I-294



I-290/I-88 INTERCHANGE AT I-294 UPCOMING ANTICIPATED DETOURS

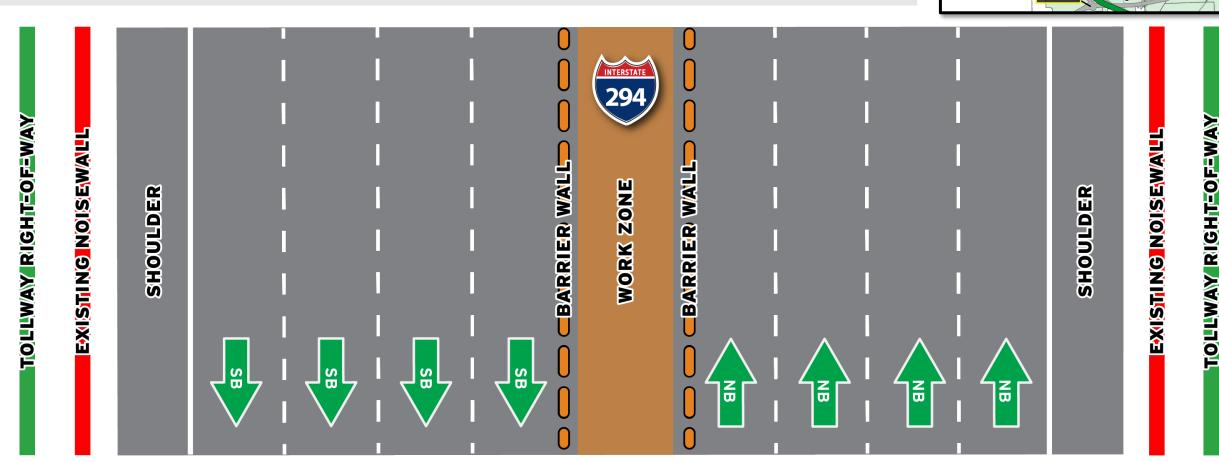


Northbound I-294 to Westbound IL 38 (Roosevelt Road) May 2023 through the end of October 2023



Northbound I-294 to Eastbound I-290 October 2023 through the end of the year





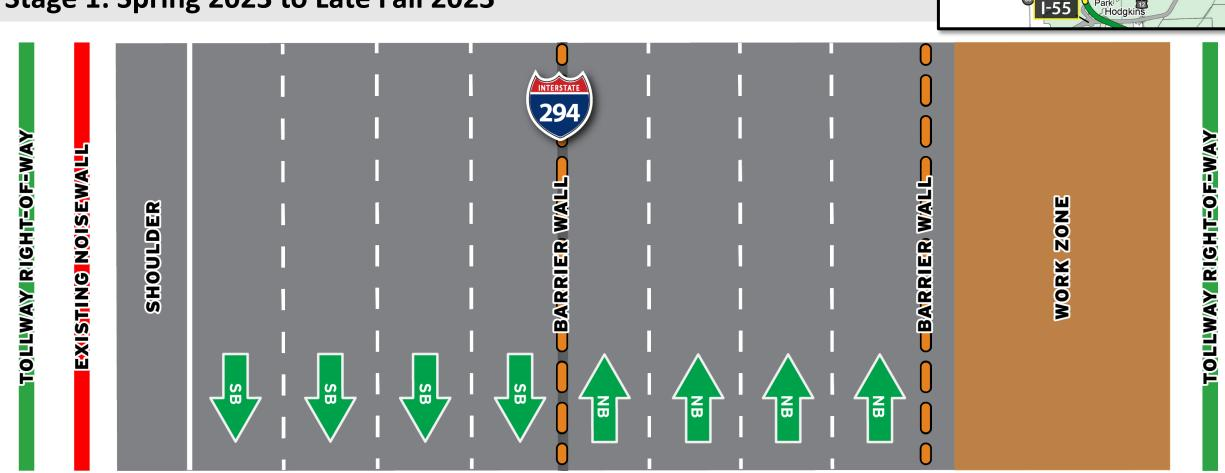
Pre-Stage: Winter 2022 to Spring 2023

I-294 CONSTRUCTION STAGING

I-55 to Cermak Road

Subject to change. Presented by Jeffrey J. Allen and Rocco Zucchero on April 28, 2023

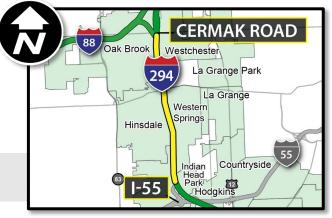




I-294 CONSTRUCTION STAGING

I-55 to Cermak Road

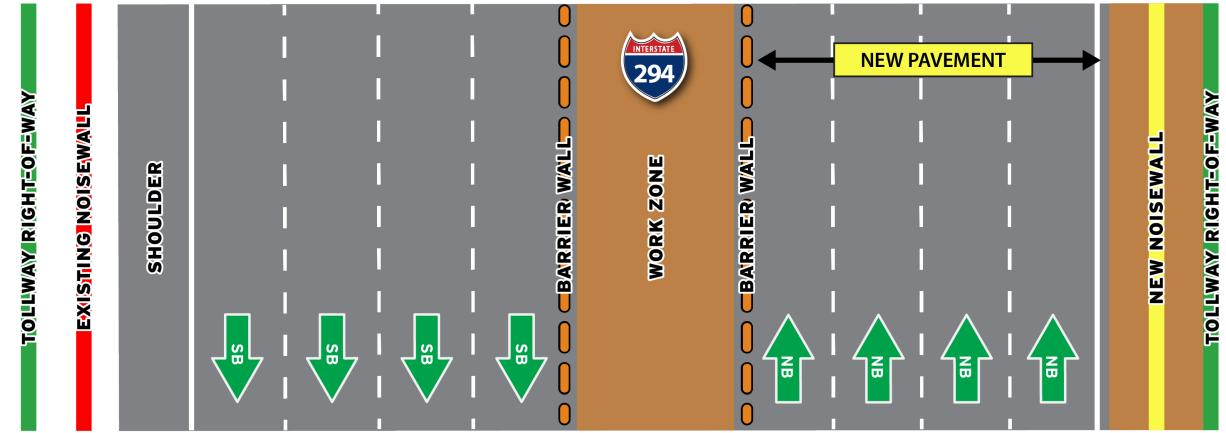
Stage 1: Spring 2023 to Late Fall 2023



I-294 CONSTRUCTION STAGING

I-55 to Cermak Road

Stages 2 and 3: Winter 2023/2024 to Spring 2024



CERMAK ROAD

La Grange Park

La Grande

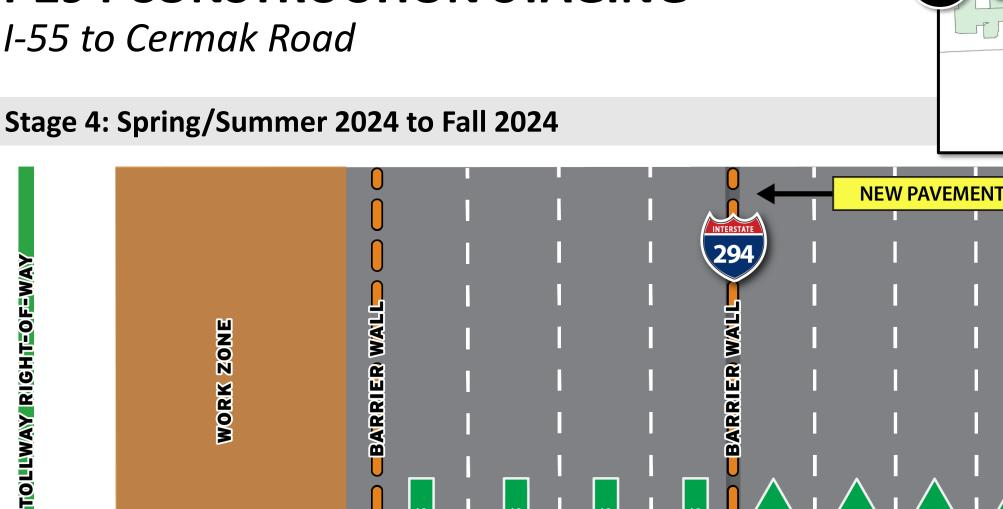
Westchester

Western

ak Brook

Hinsdale

I-55



SB

SB

S

Ē

RR

NB

NB

B

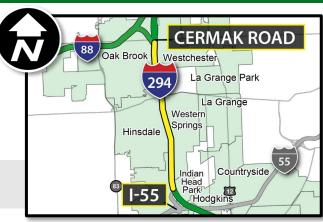
SB

I-294 CONSTRUCTION STAGING

I-55 to Cermak Road

BARRIER WALL WORK

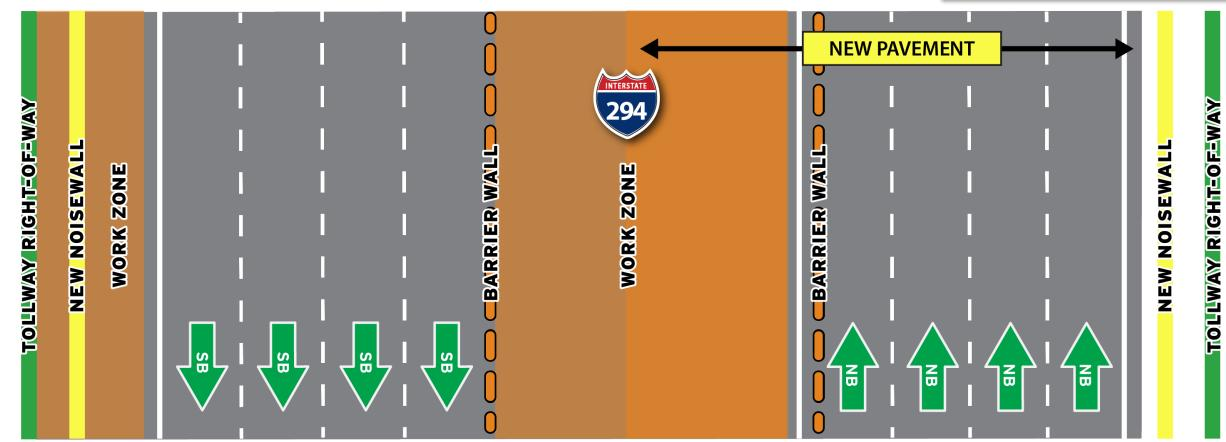
ZONE

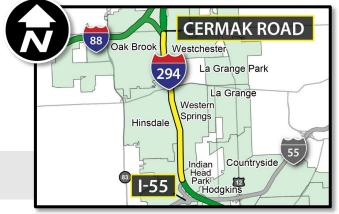


SHOULDER

NB

I-294 CONSTRUCTION STAGING I-55 to Cermak Road Stages 5 and 6: Winter 2024/2025 to Spring 2025

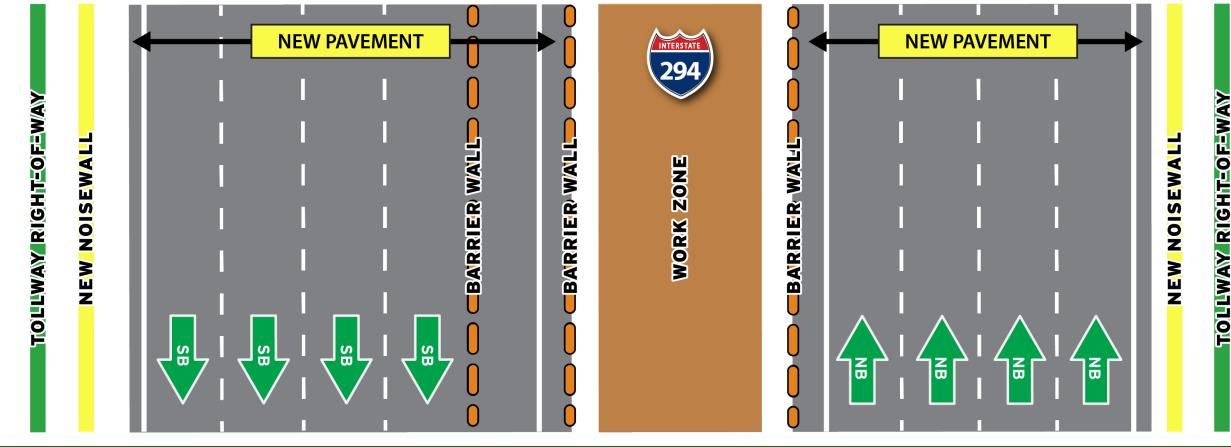


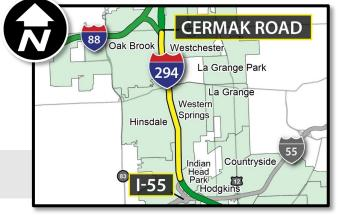


I-294 CONSTRUCTION STAGING

I-55 to Cermak Road

Stage 7: Summer 2025 to Fall 2025

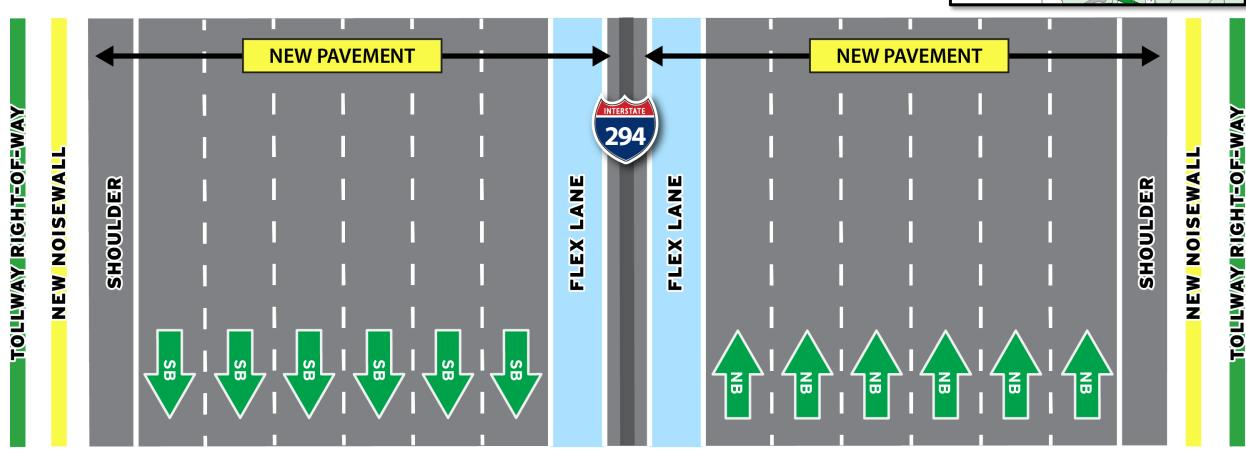


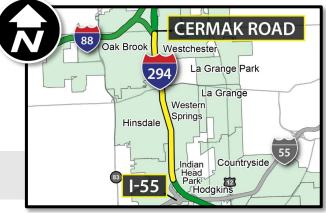


I-294 CONSTRUCTION STAGING

I-55 to Cermak Road

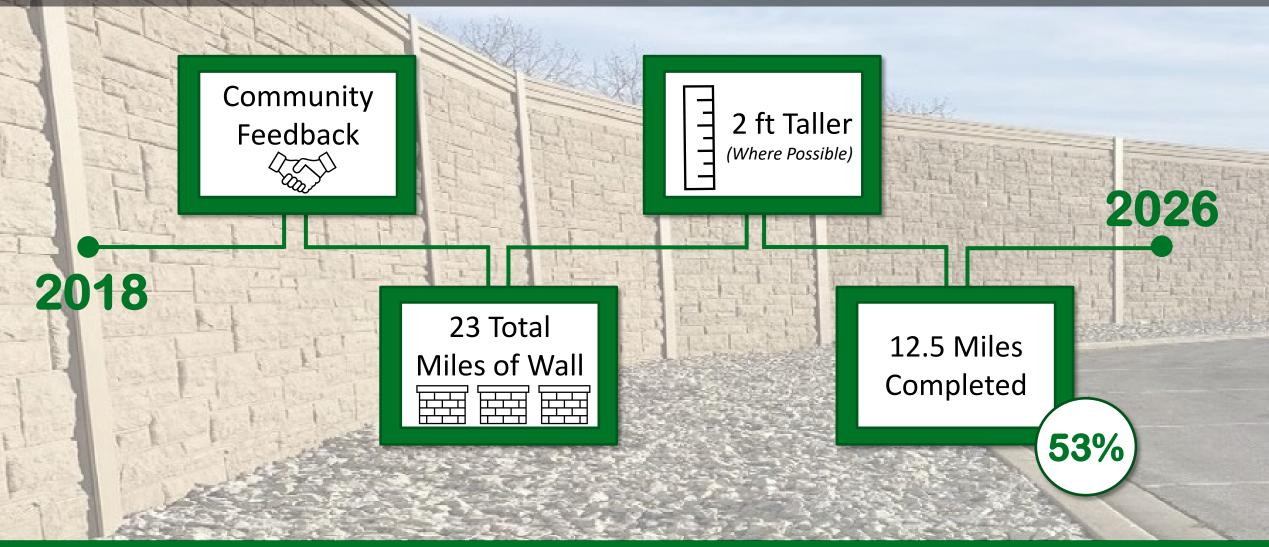
Final Configuration





NOISEWALLS





NOISEWALLS – GROUND VS STRUCTURE





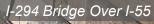


2023 CONSTRUCTION

Work hours overview

- Permanent maintenance of traffic
- Temporary maintenance of traffic
- Holidays
- Work on municipal streets and in parks and recreation areas
- Work on railroad right-of-way
- Work performed by third-party contractors

Construction communications



SMART ROADS

HOW IT WORKS

Over-the-road signs installed every half mile between 95th Street and Balmoral Avenue on I-294 allow the Tollway to communicate travel times, traffic incident information, lane closures and traffic pattern changes.



A diagonal yellow arrow indicates that vehicles need to change lanes.



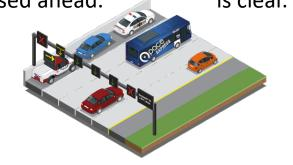
A **downward yellow** arrow indicates to drive with caution.



The signs over the road will display a **red "X"** when the lane is closed ahead.



A **downward green** arrow indicates the lane is clear.



SCORECARD





Freight



Improve travel reliability, performance, access, economic opportunity, mobility and growth





Support financially viable solutions



Encourage an open and collaborative regional planning process







2023 CONSTRUCTION



Balmoral Avenue to Ogden Avenue Shannon Armstrong 630-371-8222 sarmstrong@transystems.com

Ogden Avenue to 95th Street Kate Organ 630-470-0180 <u>klorgan@transystems.com</u>

Director of Communications Mandi Jennings 630-335-4566 mjennings@transystems.com

24/7 Hotline 630-246-2930 294tristate@getipass.com





THANK YOU

Mile Long Bridge

Presented by Jeffrey J. Allen and Rocco Zucchero on April 28, 2023